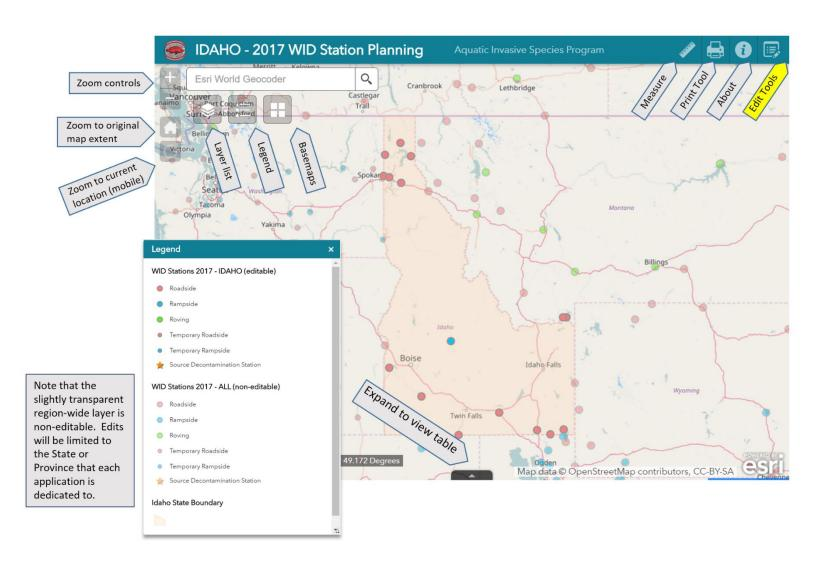
2017 Watercraft Inspection & Decontamination (WID) Station Planning App

Purpose: Support the regional compilation and review of proposed WID station locations and hours of operation.

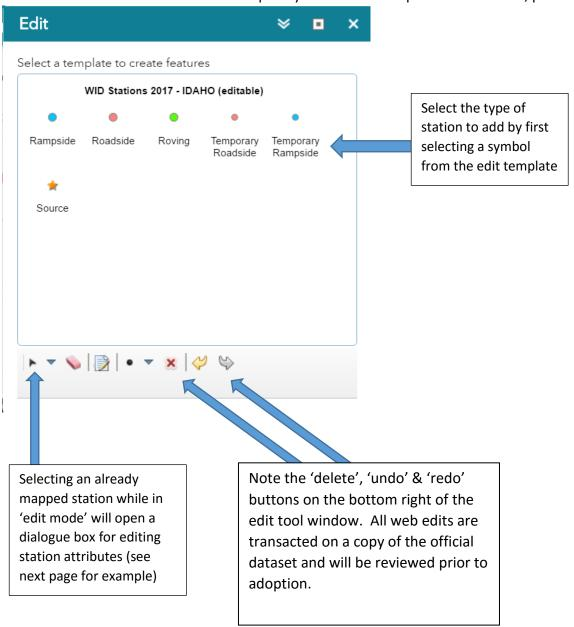
How: Each State / Province will have access to a web mapping application dedicated to the jurisdiction. This tool allows AIS Coordinators to confirm and modify information about the WID stations planned for operation in the 2017 season under current funding. Each coordinator can also share summary information on each station's activity during the 2016 season.

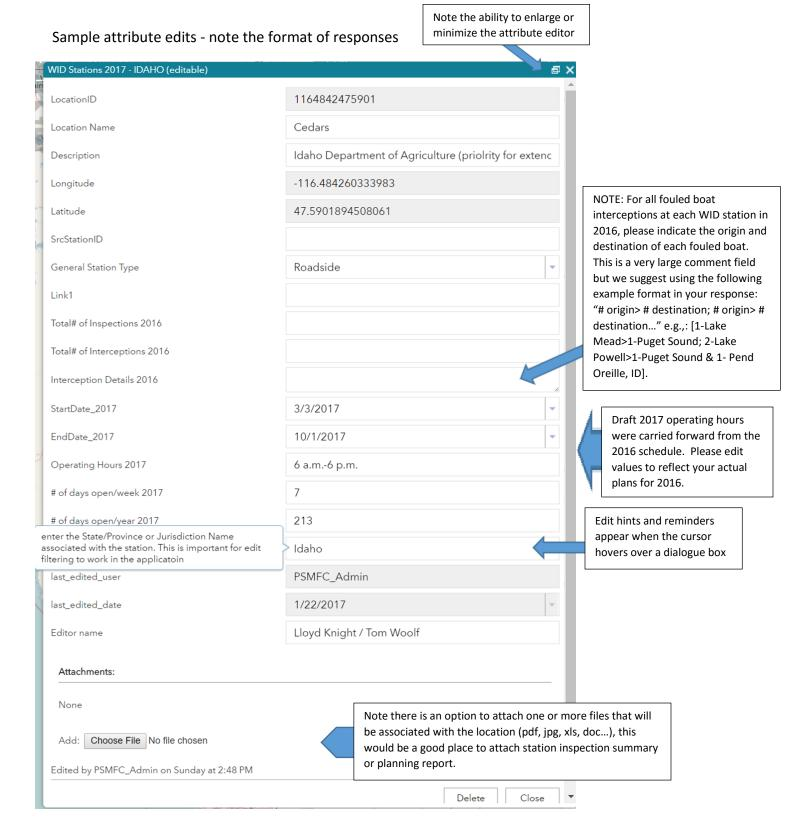
Instructions:

- 1. Using the State/Province specific link and credentials provided, login to the web mapping application.
- 2. Explore the map using basic navigation tools. The interface is basic and allows panning, zooming and clicking on features to reveal attributes for mapped locations.



3. Use the Edit tool icon to begin editing information for each station. When the below window below is displayed, you are in 'edit mode' and can edit attributes for an existing selected location, or add new proposed stations. If a station that was used in a prior year will not be operational in 2017, please DO NOT DELETE





4. When finished editing information for a location, simply close the attribute window. All edits will be automatically saved as you go. There is no distinct 'save' button. Edits will be reflected in near real time on the regional version of the WID Stations and Map notes layers. These and other layers may be toggled on/off using the layer list tool. Thanks for your cooperation!

Van C. Hare - GIS Manager, *Pacific States Marine Fisheries Commission* vhare@psmfc.org